GEOGRAPHY FORM 2 END OF TERM 1 2023



(4mks)

MARKING SCHEME

SECTION A

1.	a) Define the term solar system	(1mk)
	sun and the nine planets orbiting around it	
	b) List down two theories that explain the origin of the solar system	(2mks)
	- passing star theory	
	- Nebula cloud theory	
2.	a) Give a brief explanation about the origin of the earth	(4mks)
	- 3 rd planet on the solar system	
	- formed about 4600 million years ago	
	- a hot mass of gas was thrown off the sun	
	- these gases cool to form liquid	
	- Heavier material collected at the centre to form the core	
	- Less heavier formed mantle and crust	
	- As cooling continued the outer part of the earth hardened fa	aster to form crust.
Fill	in the blank spaces on the dimension of the earth	(4mks)
	-Equatorial diameter 12762 km	

-Polar diameter
-Equatorial circumference
-Polar circumference
39955 km

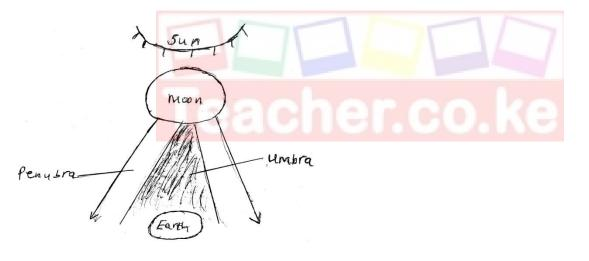
c) List down four proofs that the earth is spherical

- circumnavigation
- Approaching ship
- earth rotates from west to East

b)

- Eclipse of the moon
- Earth curved horizon
- All other planets are round
- Aerial photographs
- 3. a) List down four effects of rotation of the Earth
- Day and night
- Difference of 1 hour between meridians 15° apart.
- Deflection of winds and ocean currents
- Variation in speed of air masses
- Rising and falling of ocean tides

b) With the aid of a well labeled diagram, explain how solar eclipse occurs (4mks)



4. a) Define the term weather

(1mk)

(4mks)

condition of the atmosphere of a given place at a specific time over a short period of time e.g. a day, month or a year.

b) List down four factors that determine the amount of solar radiation which reaches the earth

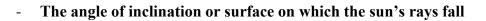
surface.

(4mks)

- intensity of suns radiation in space
- Transparency of the atmosphere i.e. transmission absorption, scattering and reflection



- Position of the earth on its orbit



- Area and nature of the surface on which rays fall
- 5. a) Explain the term humidity

Condition of the atmosphere with reference to its water vapour content

b) Differentiate between absolute humidity and relative humidity (2mks)

Absolute – amount of water vapour in a given volume of air at a particular temperature expressed in gm/m³

Relative – Ratio between absolute humidity of a given mass of air and the maximum amount

of H₂O vapour that it can hold at the same temperature.

6. a) What is the meaning of the term winds? (1mk)

Moving air over the earth's surface

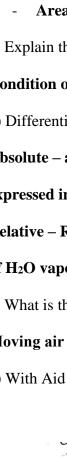
b) With Aid of well labeled diagrams explain how land and sea breezes occur (6mks)

0 4 4 warmen ART low? Pressus e etze Land (5) time voai FACENCEIT RUIT He He THEI pressure Land

7. a) Name the four main zones of the atmosphere

(4mks)

- Troposphere
- Stratosphere
- Mesosphere
- Thermosphere/ionosphere





(1mk)

b) Differentiate between negative, positive and zero lapse rate.	(3mks) eacher.co.ke
Negative – Temp increase with increase in altitude	
Zero- no charge in temp with increase in altitude	
Normal lapse rate – decrease in temperature with increase in height	
c) What is the ozone layer?	(2mks)
Layer that absorbs ultra- violet rays from the sun/protective layer	
d) What is its importance to man?	(2mks)

- Protective layer, shields man from ultra-violet rays which may cause skin cancer and other forms of ailments.

8. The table below shows rain fall and temperature in town x use it to answer the questions that follow

Months	j	F	М	А	М	J	J	А	S	0	N	D
Temp °C	23	24	26	28	29	28	26	26	26	30	28	25
Rainfall	3	0	3	10	18	500	720	408	300	70	15	0
mm												

a) Calculate

- i. The total annual rainfall (2mks)
 2038
 ii. The mean monthly rainfall (2mks)
 169.83
 iii. The annual range of temperature (2mks)
 - drifference between highest and lowest mean niontaly temperature in year $30-23 = 7^{\circ}C$

	iv.	The mean annual temperat	ure		^(2mks) Feacher.co.ke	
		Mean annual temp =	sum mean monthly to	<u>emperature</u>	<u>319</u>	
			12	12		
			26.58°C			
b)	Using	the table indicate the follow	ving			
	i.	The wettest month			(1mk)	
		July				
	ii.	The hottest month			(1mk)	
		October				
	iii.	The coolest month			(1mk)	
		January				
			SECTION B			
9.	a) Det	fine the term Earth movemen	nts		(1mk)	
	Move	ement of cr <mark>ustal rocks by fo</mark>	orces originating and ope	erating in the	interior of the earth	
	known as tec <mark>tonic forces</mark>					
	b) Fo	ormation of internal or Exter	nal land forms by tectonic	forces is dete	ermined by the following	
					(3mks)	
	-	Nature and age of the ear	rth's materials e.g degre	e of elasticity		
	-	Type of movement involv	ved			
	-	Intensity and scale of the	forces involved.			
	c) Lis	t down two types of earth me	ovements		(2mks)	
	- Hor	izontal/orogenic/lateral				
	- Ver	tical /Epeirogenic				
	c) a)	Give two causes of earth me	ovements		(2mks)	
	-	Magma movement				

- Gravitational force
- Convectional currents
- Isostatic adjustment

b) List down thre evidences supporting continental drift theory (3mks)

- Climatolog
- sea floor spreading
- jig saw fit of continental margin
- geological structure
- paleomagnetic studies
- ancient glacial deposits
- mid-Atlantic ridge
- d) List down three types of boundaries associated with plate tectonic movements
 - Extension/constructive margins
 - Compressional /destructive margin
 - transform faults /conservative margins
- e) a) Define the term folding (1mk)

-bending/ crumbling of rocks on the earth's crust

- b) Briefly explain the process of folding
 - compression of rocks anticlines and synclines formed
 - geosynclines filled with rediments -pressure created due to additional weight
 - Compression in the earth's crust- sediments wrinkle forming foreland and back land



(3mks)

(3mks)



(5mks)

- c) List down three different types of folds
 - simple symmetrical
 - asymmetrical
 - over fold
 - isoclinals fold
 - recumbent fold
 - napple/over thrust
 - Aticlinorium synclinorium complex
- d) List down three features resulting from folding (3mks)
 - fold mountains
 - Escarpments
 - synclinal valley
 - depressions

e) Fill in the gaps below

	Fold mountain	where found
i.	Atlas	N.W Africa
ii.	Alps	Europe
iii.	Himalagas	Asia
iv.	Andes	S. America
v.	Rockies	North America

f) Give three significances of folding to human activities (3mks)
10 a) Define the term faulting (1mk)

It is cracking or fracturing of rocks of the earth's crust



b) List down three types of faults	(3mks)
- Normal fault	
- Reversed fault	
- tear, shear slip fault	
- Thrust fault	
- An anti-clinal fault	
c) i)What is a rift valley?	(1mk)

Long narrow trough between two or more parallel faults with steep faults scarps on either side.

ii) Me	ii) Mention three ways in which the rift valley may have been formed (3mks)								
-	 Tension compression 								
- f) a)	Anticlinal archingf) a) Explain the meaning of the following terms;								
i.	A picture	(1mk)							
	An image of an actual object represented either as drawing, pa	ainting or photograph							
ii.	A map	(1mk)							
Repr	Representation of part or whole earth on a flat surface e.g. sheet of paper and drawn to scale								
iii.	A plan	(1mk)							
	Map of a place or a picture drawn to scale for a specific use.								
iv.	Give three uses of maps	(3mks)							
-	giving direction and location of place								

- showing human and economic activities
- indicate physical features
- showing weather trends

- showing political and administrative boundaries
- for military strategy



