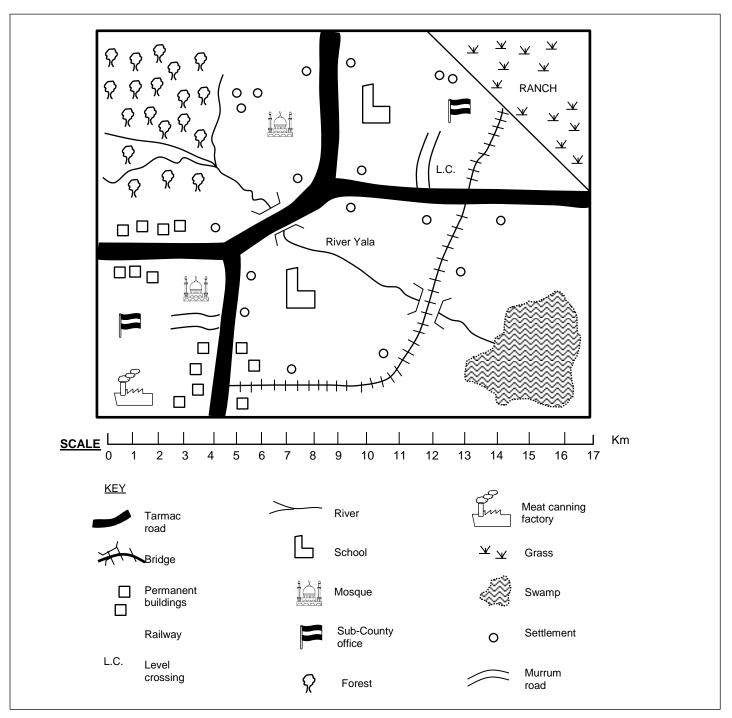
SHINYALU SOUTH CLUSTER

EVALUATION TEST TERM III -2019 SSRE STD SIX (6)

Times: 2 hrs 15 Mins

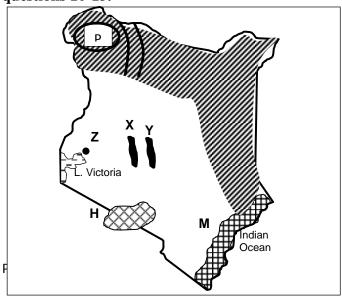
MANGOKHO AREA



- 1. It is true to say that MANGOKHO AREA is a _____
 - A. County B. District
- C. Division D. LocationThe administrative head of MANGOKHO AREA is the _____
- A. County Governor
- B. Deputy couty commissioner
- C. Assistant county commissioner
- D. County representative.
- 3. River Yala rises from _____
 - A. South East B. South West

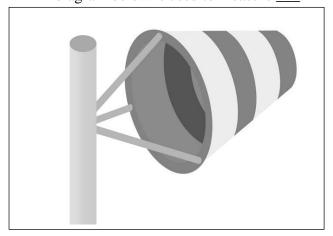
C. North East D. North West 4. The Railway line was built to Mainly transport ___ A. Trade goods B. Beef animals C. Passangers D. Canned meat. 5. What do you think the constituency development fund should first think to establish in MANGOKHO AREA? A. A Swimming pool B. A disco hall C. A health facility D. Another school 6. Which of the following economic activities is practiced by residents of Mangokho Area? A. Crop farming B. Beef farming C. Dairy farming D. Lumbering 7. Majority of people who live in MANGOKHO Area are __ A. Christians B. Hindus C. Muslims D. Sikhs 8. Which one among the following shows plain Nilotes only? A. Marakwet, Pokot, Tugen. B. Turkana, Samburu, Maasai. C. Samburu, Kipsigis, Pokot. D. Njemps, Turkana, Keiyo 9. According to the Kenya constitution, the parliament is made up of _ A. National assembly and the senate. B. County assembly and the senate C. National assembly only D. National assembly and county assembly.

Use the map of Kenya below to answer questions 10-15.



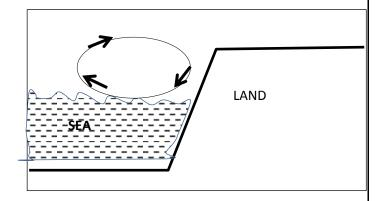
10. The shaded part of	C 41
1 1 .	f the map of Kenya is
sparsely populated	
A. Presence of tso	
B. Presence of w	
C. Little and unre	eliable rainfall.
D. Insecurity.	
	rked X and Y are
and respective	
A. Mt. Kenya, Al	
B. Mau ranges, N	Iyandarua Ranges
C. Nyandarua Ra	nges, Mau Ranges
D. Cherangany H	ills, Mau Ranges.
12. The plains marked	l P are called
A. Loita Plains	
B. Awara Plains	
C. Bokhol Plains	
D. Lotikipi Plains	
13. The community th	nat occupies the area
marked H is	
A. Wapare	B. Maasai
C. Wachagga	D. Akamba
14. The town marked	
A. An Administra	
B. A communica	
C. A fishing cent	
D. Industrial cent	
15. The vegetation co	mmonly found in the
area marked M is	•
A. Kiverine vege	tation.
A. Riverine veget B. Planted forest	tation.
B. Planted forest	
B. Planted forestC. Mangrove fore	est
B. Planted forestC. Mangrove foreD. Swamp vegeta	est ation.
B. Planted forestC. Mangrove forD. Swamp vegeta16. River Athi has its	est ation. source at
B. Planted forestC. Mangrove forD. Swamp vegeta16. River Athi has itsA. Mt. Kenya	est ation. source at B. Taita Hills
B. Planted forestC. Mangrove foreD. Swamp vegeta16. River Athi has itsA. Mt. KenyaC. Chyulu hills	est ation. source at B. Taita Hills D. Ngong Hills
 B. Planted forest C. Mangrove fore D. Swamp vegeta 16. River Athi has its A. Mt. Kenya C. Chyulu hills 17. The equivalent of 	est ation. source at B. Taita Hills D. Ngong Hills a parliament in
B. Planted forest C. Mangrove fore D. Swamp vegeta 16. River Athi has its A. Mt. Kenya C. Chyulu hills 17. The equivalent of traditional Bugand	est ation. source at B. Taita Hills D. Ngong Hills
B. Planted forest C. Mangrove fore D. Swamp vegeta 16. River Athi has its A. Mt. Kenya C. Chyulu hills 17. The equivalent of traditional Bugand as	est ation. source at B. Taita Hills D. Ngong Hills a parliament in da kingdom was known
 B. Planted forest C. Mangrove fore D. Swamp vegeta 16. River Athi has its A. Mt. Kenya C. Chyulu hills 17. The equivalent of traditional Bugand as A. Lukiiko 	est ation. source at B. Taita Hills D. Ngong Hills a parliament in la kingdom was known B. Katikiro
B. Planted forest C. Mangrove for D. Swamp vegeta 16. River Athi has its A. Mt. Kenya C. Chyulu hills 17. The equivalent of traditional Bugand as A. Lukiiko C. Omulamuzi	est ation. source at B. Taita Hills D. Ngong Hills a parliament in da kingdom was known B. Katikiro D. Omwanika
B. Planted forest C. Mangrove for D. Swamp vegeta 16. River Athi has its A. Mt. Kenya C. Chyulu hills 17. The equivalent of traditional Bugand as A. Lukiiko C. Omulamuzi 18. The Galla who live	est ation. source at B. Taita Hills D. Ngong Hills a parliament in da kingdom was known B. Katikiro D. Omwanika e in North Eastern part
B. Planted forest C. Mangrove for D. Swamp vegeta 16. River Athi has its A. Mt. Kenya C. Chyulu hills 17. The equivalent of traditional Bugand as A. Lukiiko C. Omulamuzi 18. The Galla who liv of Kenya are also	est ation. source at B. Taita Hills D. Ngong Hills a parliament in da kingdom was known B. Katikiro D. Omwanika e in North Eastern part called
B. Planted forest C. Mangrove fore D. Swamp vegeta 16. River Athi has its A. Mt. Kenya C. Chyulu hills 17. The equivalent of traditional Bugand as A. Lukiiko C. Omulamuzi 18. The Galla who liv of Kenya are also A. Oromo	est ation. source at B. Taita Hills D. Ngong Hills a parliament in da kingdom was known B. Katikiro D. Omwanika e in North Eastern part called B. Boni
B. Planted forest C. Mangrove fore D. Swamp vegeta 16. River Athi has its A. Mt. Kenya C. Chyulu hills 17. The equivalent of traditional Bugand as A. Lukiiko C. Omulamuzi 18. The Galla who live of Kenya are also A. Oromo C. Borana	est ation. source at B. Taita Hills D. Ngong Hills a parliament in da kingdom was known B. Katikiro D. Omwanika e in North Eastern part called B. Boni D. Gabbra.
B. Planted forest C. Mangrove for D. Swamp vegeta 16. River Athi has its A. Mt. Kenya C. Chyulu hills 17. The equivalent of traditional Bugand as A. Lukiiko C. Omulamuzi 18. The Galla who liv of Kenya are also A. Oromo C. Borana 19 is not a ba	est ation. source at B. Taita Hills D. Ngong Hills a parliament in da kingdom was known B. Katikiro D. Omwanika e in North Eastern part called B. Boni D. Gabbra. asic human want.
B. Planted forest C. Mangrove fore D. Swamp vegeta 16. River Athi has its A. Mt. Kenya C. Chyulu hills 17. The equivalent of traditional Bugand as A. Lukiiko C. Omulamuzi 18. The Galla who liv of Kenya are also A. Oromo C. Borana 19 is not a bat A. Clothing	est ation. source at B. Taita Hills D. Ngong Hills a parliament in da kingdom was known B. Katikiro D. Omwanika e in North Eastern part called B. Boni D. Gabbra. asic human want. B. Shelter
B. Planted forest C. Mangrove fore D. Swamp vegeta 16. River Athi has its A. Mt. Kenya C. Chyulu hills 17. The equivalent of traditional Bugand as A. Lukiiko C. Omulamuzi 18. The Galla who live of Kenya are also A. Oromo C. Borana 19 is not a bata. Clothing C. Food	est ation. source at B. Taita Hills D. Ngong Hills a parliament in da kingdom was known B. Katikiro D. Omwanika e in North Eastern part called B. Boni D. Gabbra. asic human want. B. Shelter D. Vehicle
B. Planted forest C. Mangrove for D. Swamp vegeta 16. River Athi has its A. Mt. Kenya C. Chyulu hills 17. The equivalent of traditional Bugand as A. Lukiiko C. Omulamuzi 18. The Galla who liv of Kenya are also A. Oromo C. Borana 19 is not a ba A. Clothing C. Food 20. Which one of the	est ation. source at B. Taita Hills D. Ngong Hills a parliament in da kingdom was known B. Katikiro D. Omwanika e in North Eastern part called B. Boni D. Gabbra. asic human want. B. Shelter D. Vehicle following is not a
B. Planted forest C. Mangrove fore D. Swamp vegeta 16. River Athi has its A. Mt. Kenya C. Chyulu hills 17. The equivalent of traditional Bugand as A. Lukiiko C. Omulamuzi 18. The Galla who live of Kenya are also A. Oromo C. Borana 19 is not a bat A. Clothing C. Food 20. Which one of the modern fishing me	est ation. source at B. Taita Hills D. Ngong Hills a parliament in da kingdom was known B. Katikiro D. Omwanika e in North Eastern part called B. Boni D. Gabbra. asic human want. B. Shelter D. Vehicle following is not a
B. Planted forest C. Mangrove fore D. Swamp vegeta 16. River Athi has its A. Mt. Kenya C. Chyulu hills 17. The equivalent of traditional Bugand as A. Lukiiko C. Omulamuzi 18. The Galla who live of Kenya are also A. Oromo C. Borana 19 is not a bata. Clothing C. Food 20. Which one of the modern fishing mata. Use of traps	est ation. source at B. Taita Hills D. Ngong Hills a parliament in da kingdom was known B. Katikiro D. Omwanika e in North Eastern part called B. Boni D. Gabbra. asic human want. B. Shelter D. Vehicle following is not a
B. Planted forest C. Mangrove fore D. Swamp vegeta 16. River Athi has its A. Mt. Kenya C. Chyulu hills 17. The equivalent of traditional Bugand as A. Lukiiko C. Omulamuzi 18. The Galla who live of Kenya are also A. Oromo C. Borana 19 is not a bat A. Clothing C. Food 20. Which one of the modern fishing me	est ation. source at B. Taita Hills D. Ngong Hills a parliament in da kingdom was known B. Katikiro D. Omwanika e in North Eastern part called B. Boni D. Gabbra. asic human want. B. Shelter D. Vehicle following is not a

- D. Long lining
- 21. The weather instrument shown in the diagram below is used to measure ____.



- A. Speed of wind
- B. Amount of rainfall
- C. Strength of the wind
- D. Atmospheric pressure

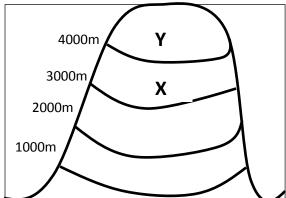
Use the diagram below to answer questions 22-23.



- 22. The above diagram shows _____
 - A. A sea breeze
 - B. A land breeze
 - C. Convectional rainfall
 - D. Relief rainfall
- 23. The above factor influencing climate is experienced mostly at ___
 - A. Noon
- B. Day time
- C. Midnight only D. Night
- 24. _____ town developed as result of industrial activities.
 - A. Dar es Salaam
 - B. Kampala
 - C. Thika
 - D. Dodoma
- 25. Which one of the following methods of mining is used to extract fluorspar?
 - A. Adit method
 - B. Open cast method

- C. Dredging
- D. Scooping
- 26. How many women representatives are elected to the Kenya National Assembly?
 - A. 290 B. 47 C. 16 D. 210
- 27. The population distribution in Eastern Africa is mainly influenced by _____
 - A. Vegetation
- B. Climate
- C. Drainage
- D. Relief.
- 28. Which among the given crops would not be grown under irrigation?
 - A. Sisal
- B. Cotton
- C. Sugarcane
- D. Rice
- 29. Which one of the following species of fish is not found in Marine fishing grounds?
 - A. Mackerel
- B. Sardine
- C. Herrings
- D. Tilapia
- 30. The following are Highland Nilotes
 - except____A. Tugen
- B. Nandi
- C. Marakwet
- D. Njemps

Use the diagram below to answer questions 31-32.



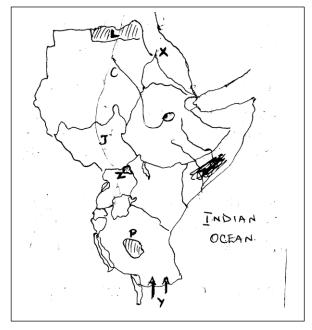
31. The vegetation found at the part marked \boldsymbol{X}

is

- A. Bamboo
- B. Rain forest
- C. Heath and Moorland D. Savanna
- 32. Which one of the following is true about the part marked Y?
 - A. The vegetation is rainforest
 - B. It has bare rocks and snow
 - C. It experiences high temperatures
 - D. It is always covered by clouds.
- 33. The source of River Nile is _____
 - A. Mediterranean sea
 - B. Lake Victoria
 - C. Lake Kyoga
 - D. Indian Ocean
- 34. Which one of the following industries is the most common in Eastern Africa?

- A. Service
- B. Manufacturing
- B. Processing
- D. Assembly
- 35. A group of people who descend from common ancestor form a
 - A. Tribe
- B. Clan
- C. Family
- D. Community.
- 36. Which one of the following explains what a school Motto is all about?
 - A. To entertain the pupils
 - B. School's location
 - C. School's identity
 - D. School's aims and beliefs
- 37. Who among the following people is not a member of the extended family
 - A. Sister
 - B. Brother
 - C. Nephew
 - D. Mother
- 38. Tanganyika got independence on 9th December 1961 under which political party?
 - A. Chama cha Mapinduzi
 - B. Tanganyika African National Union
 - C. Tanganyika African Association.
 - D. Afro-Shirazi party.

Use the diagram of Eastern Africa Provided below to answer questions 39-45.



- 39. The water body marked X is called
 - A. Mediterranean sea
 - B. Gulf of Aden
 - C. Indian Ocean
 - D. Red sea.
- 40. The community that entered Tanzania through route Y is ____

A. Makonde B. Ngoni	
C. Zulu D.Nyamwezi	
41. The part marked P in Tanzania is sparsely	7
populated due to?	
A. Military training activities.	
B. Presence of tsetse flies	
C. Presence of vast swamp	
D. Presence of a large forest.	
42. The National Park in Uganda Marked Z is	2
known as	,
A. Kidepo Valley Game Park	
B. Bwidi Game Park	
C. Queen Elizabeth Game Park	
•	
D. Ugalla River Game Park	
43. The following communities are found in	
country marked J. Which one is NOT?	
A. Shilluk B. Labwor	
C. Nuer D. Dinka	
44. The main crop grown under irrigation in	
the area marked C is _	
A. Sugarcane B. Rice	
C. Bananas D. Cotton	
45. The desert marked L is known as _	
A. Ogaden desert	
B. Taru desert	
C. Chalbi desert	
D. Nubian Desert	
46. The leader of the Hehe uprising was	-
A. Chief Mkwawa	
B. Kinjeketile Ngwale	
C. Nyungu ya Mawe	
D. Chief Fundikira	
47. In Kenya, the official exercise of counting	3
people country wide is conducted after	
every	
A. 20 years B. 10 years	
C. 5 years D. 35 years	
48. Clay soils are also called	
A. Alluvial soils	
B. loam soils	
C. Sandy soils	
D. Black cotton soils	
49. Below are conditions necessary for the	
growth of a certain crop in Eastern Africa	ι.
(i) High temperature of between 21°C an	
26 ⁰ C	٠,
(ii) Well distributed rainfall of above	
1200mm per year.	

(iii) Deep fertile and well drained soils

B. Maize

(iv) Support for plants with fruit

The crop described above is _

A. Sugarcane

(v) Protection against strong winds

 C. Bananas D. Sisal 50. The main tourist attraction along the coast of Kenya and Tanzania is A. Wildlife B. Arab Settlement B. Slave caves D. Sandy beaches. 51. Which one of the following is not a densely populated area in Eastern Africa? A. Ethiopian highlands 	 A. Frequent road and railway are expensive to build. B. Roads and railway are expensive to build C. Lack of goods to transport D. Congestion at some major seaports. 60. Which one of the following is not an electronic media? 	
B. South western Ethiopia	A. Newspapers and Magazines	
C. Lake Victoria basin	B. Television	
D. Kenyan highlands	C. Radio	
52. Below is a description of a town in	D. Email	
Tanzania.	<u>CRE</u>	
(i) Located to the south west of Mt.	<u> </u>	
Kilimanjaro	61. In the Garden of Eden, God gave m	ıan
(ii) It is located on the slopes of Mt.	authority to do all the following except	
Meru		- F
(iii) It is the headquarters of East Africa	A. Naming the animals.	
Community.	B. Use plants and animals for f	food.
(iv) It houses the international criminal	C. Eat all fruits in the garden.	
tribunal for Rwanda genocide.	D. Bring the earth under control	ol.
The town described above is	62. Among the following, was told	
A. Moshi B. Dodoma	build the Ark by God.	
C. Arusha D. Dar-es-salam	A. Abraham B. Lo	ot
33. The following are problems facing sea	C. Deborah D. No	oah
fishing in Kenya and Tanzania except?	63. When God called Abraham, he was living in _	
A. Inadequate capital	A. Ur B. Hara	an
B. Pollution of Marine fishing grounds	C. Canaan D. Mori	iah
C. Shortage of water during the dry season.	64. Joseph's brothers sold him in Egypt bed	cause
D. Lack of enough refrigeration facilities	they were	
54. Which one of the following Eastern Africa	A. Angry B. Ha	110
countries does the equator pass through?	C. Jealous D. Po	
A. Ethiopia B. Somalia	65 led the children of Israel unto the	•
C. South Sudan D. Tanzania	promised land – Canaan.	
55. The smallest country in Eastern Africa is	A. Abraham B. Jet	
	C. Moses D. Jo	
A. South Sudan B. Uganda	66."I killed Naboth and took his vineyard".	. My
C. Djibouti D. Eritrea	name is	
56. The type of fish caught by use of light at	A. Saul B. Al	
night in Lake Tanganyika is	C. David D. Solomon	
A. Tilapia B. Dagaa	67 was a wise king who ruled with w	ısaom
C. Nile perch D. Mud fish	from God.	
57. The river which drains its water into Lake	A. Solomon B. Da C. Jeroboam D. El	
Turkana is A. River Juba B. River Shebelli		ian
C. River Awash D. River Omo	68. The parents of Samuel were A. Zechariah and Elizabeth.	
58. The leading county in production of Maize	B. Joseph and Mary.	
in Kenya is	C. Elkanah and Hannah	
A. Nakuru B. Trans Nzoia	D. Isaac and Rebeccah	
C. Bungoma D. Busia	69. David is remembered as a great king of	f Israel
59. Which one of the following is not a	because	. 151 ac1
problem facing transport in Eastern	A. He married many wives.	
Africa?	B. He built a palace for himself	
	2. 112 outle a parace for minion	

C. He killed wild	C. He killed wild animals		D. The Holy Communion.		
D. He brought the ark of covenant to		81 is NOT a form of child labour.			
Jerusalem.		A. Assisting parents with housework			
70 visited baby Jesus in Bethlehem.		B. Picking coffee	B. Picking coffee in plantations		
A. The Samaritan	S	C. Serving as a ho			
B. The Shepherds		D. Carrying stones in a quarry.			
C. King Herod		82. Why do people work?			
D. The Pharisees.		A. It is a punishment from God.			
1. Which one of the following shows why God		B. It is a way of living			
gives us talents?		C. It is God's command.			
A. To serve God and others.		D. To avoid oversleeping.			
B. To enrich ourselves.		83 made the wrong choice.			
C. To discriminate against other people.		A. Ananias and Saphira			
D. To boast.		B. Joseph of Arimathea.			
72 is NOT away of marking new life in		C. Ruth			
traditional African Societ			D. Nicodemus		
A. Marriage	•	84.The BEST way to use	our Leisure time is to		
C. Initiation	<u> </u>				
	3. Who of the following was stoned to death for		A. Watch movies		
his faith in Jesus?			B. Read story books		
A. Stephen	B. Paul	C. Visit friends			
C. Peter	D. Nicodemus		ck and the less fortunate.		
		85. Which one of the following is a gift of the			
74.During the Last Supper, Jesus washed His disciples feet as a sign of		Holy Spirit?			
A. Patience		A. Goodness	B Prophecy		
	D. Forgiveness.	C. Self-control			
-	<u> </u>				
75. Who among the following people was a tax collector?			86.After Jesus healed the ten lepers, the one who went back to thank Him was		
A. John	B. Zachaeus		B. A Canaanite		
C. James	D D				
76. The journey of the Isra		C. A Samaritan D. A Syrian 87. Your deskmate Jane has lost your pencil. As a			
Promised Land is found i		Christian you should _	as lost your ponent his a		
A. Genesis		A. Force her to pa	NV VOII		
C. Exodus	D. Deuteronomy	B. Report to your			
	<u> </u>		C. Report to your parents C. Report her to the teacher.		
77. 'Faith without actions is dead' These words were said by		D. Forgive her.			
A. James	B. Solomon	88.What is prayer?			
C. Peter	D. Paul	± •	and listening from Him		
		A. Talking to God and listening from Him. B. Visiting the pastor			
78. Who among the following are NOT persons		C. Going to church			
with special needs.					
A. Street families B. Albinos		D. Obeying instructions from our leaders. 89 is the last book in the Bible.			
C. The aged		A. Mathew	B. Revelation		
D. Hawkers.		C. Luke	D. Malachi		
	east the Hely Spirit come				
79.On the day of Pentecoast, the Holy Spirit came down in form of		90.Jesus loved children and			
	D Eiro	A. Played with them			
A. A cloud B.A dove	B. Fire D. Water	B. Gave them gifts			
		C. Placed His hands on them D. Welcomed them to His meetings.			
80.Christians celebrate th	ie Lasi Supper inrougn	D. welcomed the	in to his meetings.		
A. Baptism					
_	emonies				
B. Wedding Ceremonies C. Sharing meals					
C. Sharing means					