KAPSABET HIGH SCHOOL



Kenya Certificate of Secondary Education 312/2 Paper 2



To Brown		GRAPHY	Total States
NAME:		ADM NO.:	CLASS
CANDIDATE'S	SIGNATURE:		DATE:
	INTERNAL	TRIAL 1 2023	
	PAPER	? TWO	

PAPER TWO GEOGRAPHY.

INSTRUCTIONS TO CANDIDATES

This paper has two sections: <u>A & B</u>.

- Answer <u>all</u> questions in <u>section A</u>.
- ➤ In **section B**, answer **question 6** and any other **two** questions.
- ➤ All answers to be written in foolscaps provided.

FOR OFFICIAL USE ONLY

CECTION	1	2	3	4	5	
SECTION A						
	6	7	8	9	10	
SECTION B	_	,	_			

This paper consists of 8 printed pages. Candidates should check the question paper to ascertain that all pages are printed as indicated and that no pages are missing.

SECTION A

Answer all the questions in this section. 1. a) What is Agroforestry?	(2 marks)
b) Outline three exotic softwood tree species grown in Kenya.	(3 marks)
2. a) Distinguish between Land reclamation and Land rehabilitation.	(2 marks)
b) Identify three methods of Land reclamation used in Kenya.	(3 marks)
3. a) What is Eco-tourism.	(2 marks)
b) State three benefits of Domestic tourism in Kenya.	(3 marks)
4. a) Define the term Trade.	(2 marks)
b) Name three major imports of Kenya from the Middle East.5. a) Apart from road transport, give two other forms of Land transport.	(3 marks) (2 marks)

(3 marks)

b) State **three** advantages of road transport.

SECTION B

6. (a) The photograph below shows some mining activities. Study and use it to answer the questions that follow.



(i) Identify the type of photograph	n. (1 mark))

- (ii) Give reasons for your answer in (i) above. (3marks)
- (iii)Draw a rectangle measuring 10cm by 12cm to represent the photograph. (1 mark)
- (iv) On it, mark and label four main features. (4marks)
- (v) State three negative effects of the mining method shown in the photograph to the physical environment.(3marks)
- (b) (i) Name **two** gold mining areas in South Africa. (2marks)
 - (i) Describe the process of gold processing. (5marks)

(ii) Explain three economic benefits of petroleum to the oil producing countries in the Middle East region.(6 marks)

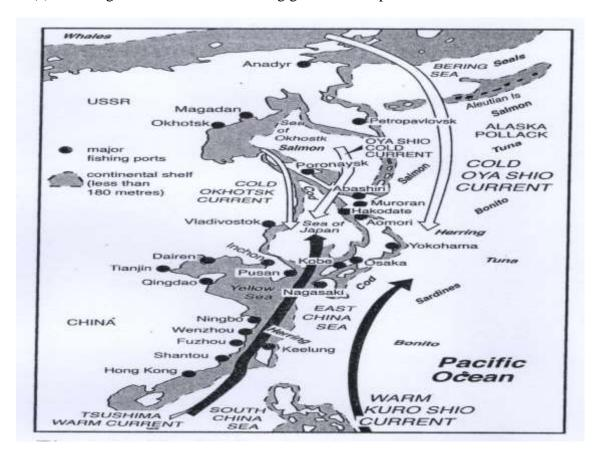
- 7. (a) (i) Define pastoral farming. (2 marks)
 - (ii) Name three pastoral communities in Kenya. (3 marks)
 - (b) (i) Identify **two** exotic beef cattle breeds kept in Kenya. (2 marks)
 - (ii) Outline **three** characteristics of nomadic pastoralism. (3 marks)
- (c) (i) Explain **three** factors favouring beef farming in Kenya. (6 marks)
 - (ii) State four similarities between beef farming in Kenya and Argentina.

(4 marks)

- (d) Your class carried a field study on tea processing.
 - (i) Outline 3 stages of tea processing that the class may have observed.

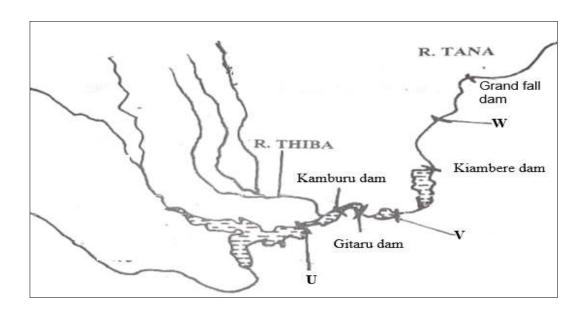
(3 marks)

- (ii) State **two** methods that the class may have used to present data. (2 marks)
- 8. (a) The diagram below shows a fishing ground in the pacific ocean.



(i)	Identify the fishing ground shown above.	(2 marks)
(ii)	Name two types of fish species found in the fishing ground above.	(2 marks)
(b) (i) Differentiate between fishing and fisheries.	(2 marks)
(i	ii) Name two inland types of fisheries in Kenya.	(2 marks)
(c) (i) Describe the long lining fishing method.	(4 marks)
(i	ii) Explain three physical factors that have influenced the development	of fishing in
J	apan.	(6 marks)
(d) (i)	State four problems that face Marine fishing in Kenya.	(4 marks)
(ii) G	ive three ways of conserving fresh water fisheries in Kenya.	(3 marks)
9. (a) (i) l	Define the term energy.	(2 marks)
(::)	Name two types of renewable energy.	(2 marks)

(b) Study the diagram of the seven forks dam power project provided below and use it to answer the questions that follow.



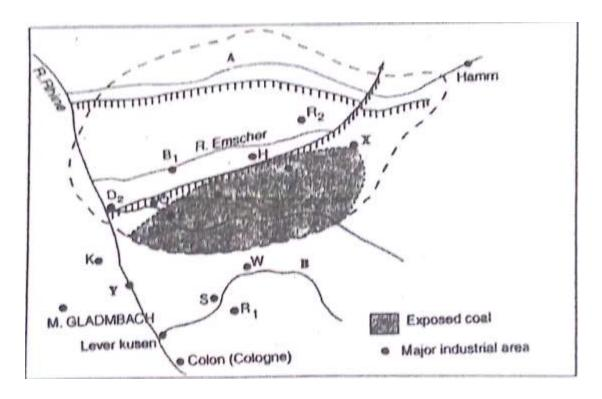
(i) Identify the dams labeled U and V. (2 marks)

(ii) Explain three physical factors that favored the establishment of the seven forkspower project. (6 marks)

- (iii) State **three** benefits of the seven forks power scheme. (3 marks)
- (c) (i) What is energy crisis? (2 marks)
 - (ii) Explain **four** effects of the energy crisis to the economies. (8 marks)
- 10. (a) (i) Define industrial decentralization. (2 marks)
 - (ii) State **three** causes of industrial inertia. (3 marks)
- (b) Name **three** non-agricultural industries in Kenya. (3 marks)
- (c) Explain **four** measures the government of Kenya is undertaking to promote

 Jua kali industry in Kenya.

 (8 marks)
- (d) Study the map of Ruhr region below and use it to answer question (a).



(i) Identify

• the river marked A. (1 mark)

• the canal marked H. (1 mark)

• the town marked Y. (1 mark)

(ii) Explain **three** human factors that led to the growth of Ruhr industrial region.

(6 marks)